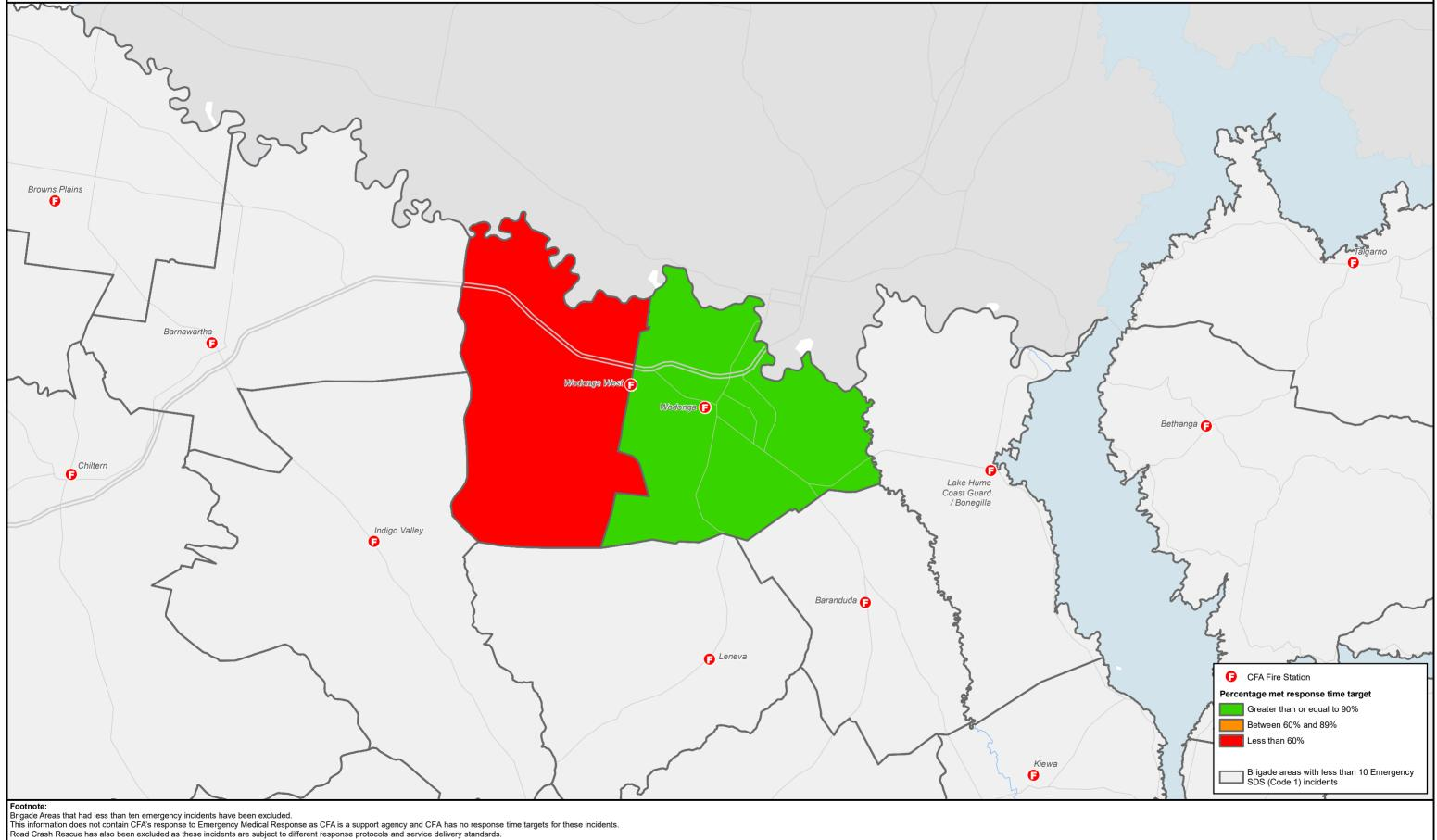
Brigade Area Emergency Response Times - Wodonga Regional City CFA has service delivery standards, which specify a response time target to attend an emergency incident. There are different service delivery standards (response times) across the State, depending on the hazards and

risks within a geographic area.

This map shows the percentage of incidents where a brigade met the response time target within its own brigade area across all hazard classes for the period of 01 October to 31 December 2018 (Q2). This map represents the individual performance of a brigade within their own area, but does not show the total service provided to the community as other brigades may respond into a neighbouring brigade.

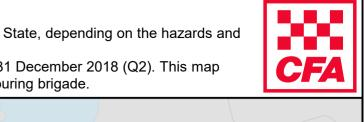


This map contains an aggregate of response time compliance across Hazard Class 2, 3 and 4.

This may may contain data for Code 1 and Code 3 responses to emergency incidents. This map contains data where incidents within the brigade area were compliant with the relevant service delivery standard. The remaining incidents may include Code 3 responses to emergency incidents

This map may contain data for MFB stations responding as a CFA Brigade where MFB has moved up to support a CFA integrated brigade

Disclaimer:



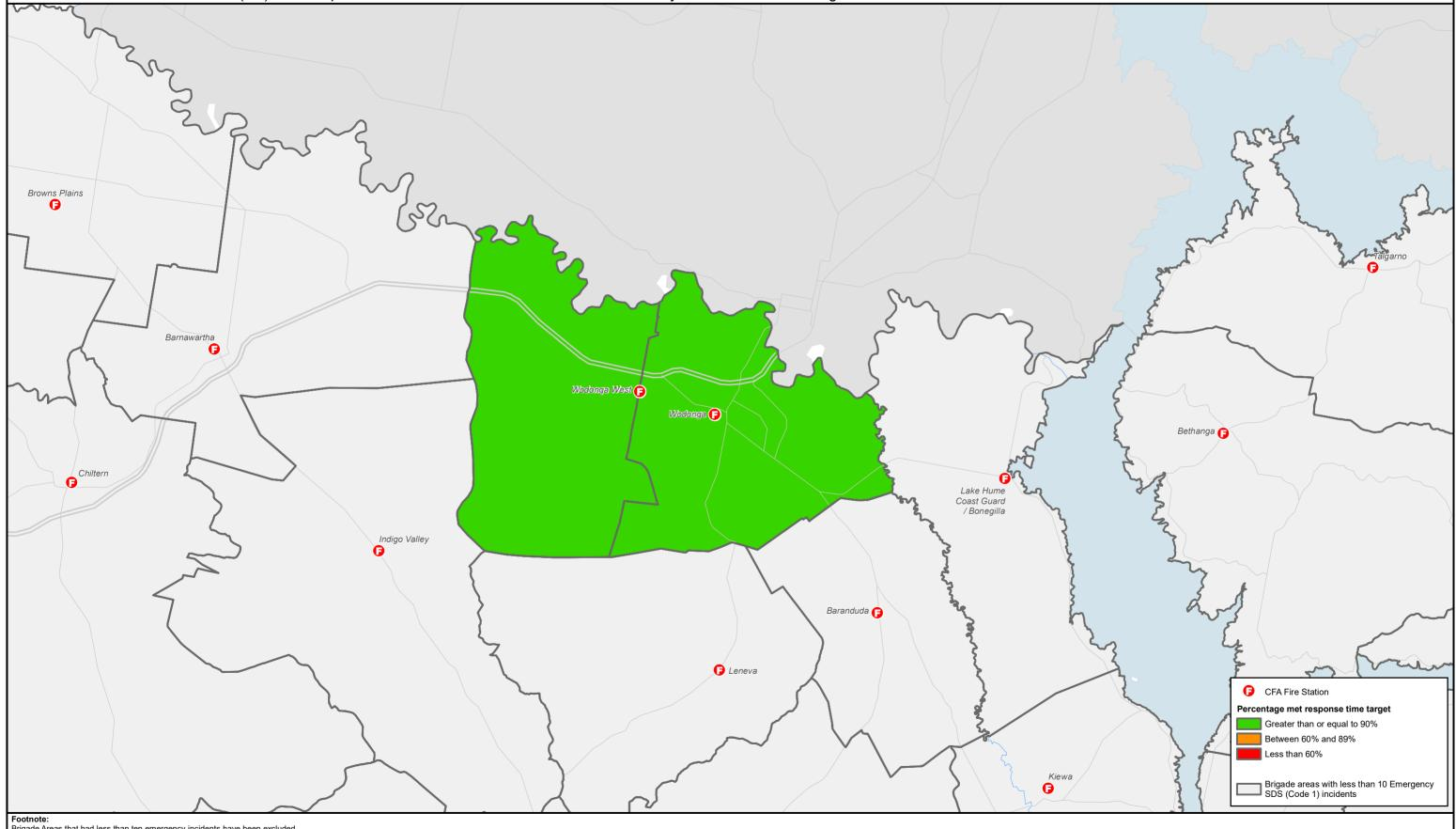
3	6	9	12	
			Kilometers	

1.5

Ν

Community Emergency Response Times - Wodonga Regional City CFA has service delivery standards, which specify a response time target to attend an emergency incident. There are different service delivery standards (response times) across the State, depending on the hazards and risks within a geographic area.

This map shows the percentage of incidents where the community received a response within the applicable service delivery standard in a brigade area across all hazard classes for the period of 01 October to 31 December 2018 (Q2). This map shows the timeliness of the service the community received within the brigade area.

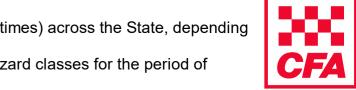


Brigade Areas that had less than ten emergency incidents have been excluded.

This information does not contain GFA's response to Emergency Medical Response as CFA is a support agency and CFA has no response time targets for these incidents. Road Crash Rescue has also been excluded as these incidents are subject to different response protocols and service delivery standards.

This map contains an aggregate of response time compliance across Hazard Class 2, 3 and 4.

Where the service delivery standard is met by any brigade, this may be from a CFA brigade outside of its own Brigade Area, MFB or SES Unit. This map may contain data for MFB stations responding as a CFA Brigade where MFB has moved up to support a CFA integrated brigade.



3	6	9	12	
			Kilometers	

1.5